# LIST OF DRAWINGS

# GENERAL SHEET

DRAWING No.	DESCRIPTION
SH/LD-01	LIST OF DRAWINGS
SH/KP-01	KEY PLAN
SH/CS-01A	TYPICAL CROSS SECTION (SHEET 01 OF 02)
SH/CS-01A	TYPICAL CROSS SECTION (SHEET 02 OF 02)
SH/RS-1/3	ROAD SIGN (SHEET 01 OF 03)
SH/RS-2/3	ROAD SIGN (SHEET 02 OF 03)
SH/RS-3/3	ROAD SIGN (SHEET 03 OF 03)

# PLAN AND PROFILE

DRAWING No.	ROAD No.	ROAD NAME	STATION	LENGTH (m)	TCS APPLICABLE
SH/PP-01	RD-1	PULIN BEHARI ROAD	STA: 0+000 TO STA: 0+412.76	412.76	TCS (TYPE-6A&6B)
SH/PP-02	RD-2	QUINTON HILLS ROAD	STA: 0+000 TO STA: 0+408.26	408.26	TCS (TYPE-3A&3B)
	RD-3	TRAVERSE LANE	STA: 0+000 TO STA: 0+143.47	143.47	TCS (TYPE-2B)
SH/PP-03_04_05	RD-4	POLICE BAZAR ROAD (PEDESTRIAN LANE)	STA: 0+000 TO STA: 0+418.83	418.83	REF : Note:1
	RD-5	THANA ROAD (PEDESTRIAN LANE)	STA: 0+000 TO STA: 0+206.46	206.46	REF : Note:2
SH/PP-06	RD-6	UMOSHAN/THANA/QUINTON HILLS/JAIL ROAD	STA: 0+000 TO STA: 0+763.85	763.85	TCS (TYPE-5) & REF : Note:2 TCS (TYPE-3A & 3B)
SH/PP-07	RD-7	VIVEKANANDA/BIVAR/TRAVERSE LANE/ BYLANE CONNECTING GS ROAD&TRAVERSE LANE	STA: 0+000 TO STA: 1+254.64	1254.64	TCS (TYPE-1,2A & 3B)
SH/PP-08	RD-8	VIVEKANANDA ROAD	STA: 0+000 TO STA: 0+496.62	496.62	REF : Note:3
	RD-8A	VIVEKANANDA ROAD	STA: 0+000 TO STA: 0+167.47	167.47	TCS (TYPE-1)
SH/PP-08A_11A_12	RD-11A	GS ROAD	STA: 0+000 TO STA: 0+152.77	152.77	
	RD-12	SP ROAD	STA: 0+000 TO STA: 0+088.40	088.40	
SH/PP-09	RD-9	TEMPLE ROAD / BYLANE CONNECTING OLD JOWAI ROAD AND TEMPLE ROAD	STA: 0+000 TO STA: 0+648.30	648.30	TCS (TYPE-2B) & REF : Note:4
SH/PP-10	RD-10	TEMPLE ROAD / PWD SECRETARIAT HILL ROAD/ OLD JOWAI ROAD	STA: 0+000 TO STA: 0+624.95	624.95	TCS (TYPE-1)
SH/PP-11	RD-11	KEATING ROAD	STA: 0+000 TO STA: 0+356.62	356.62	TCS (TYPE-7)

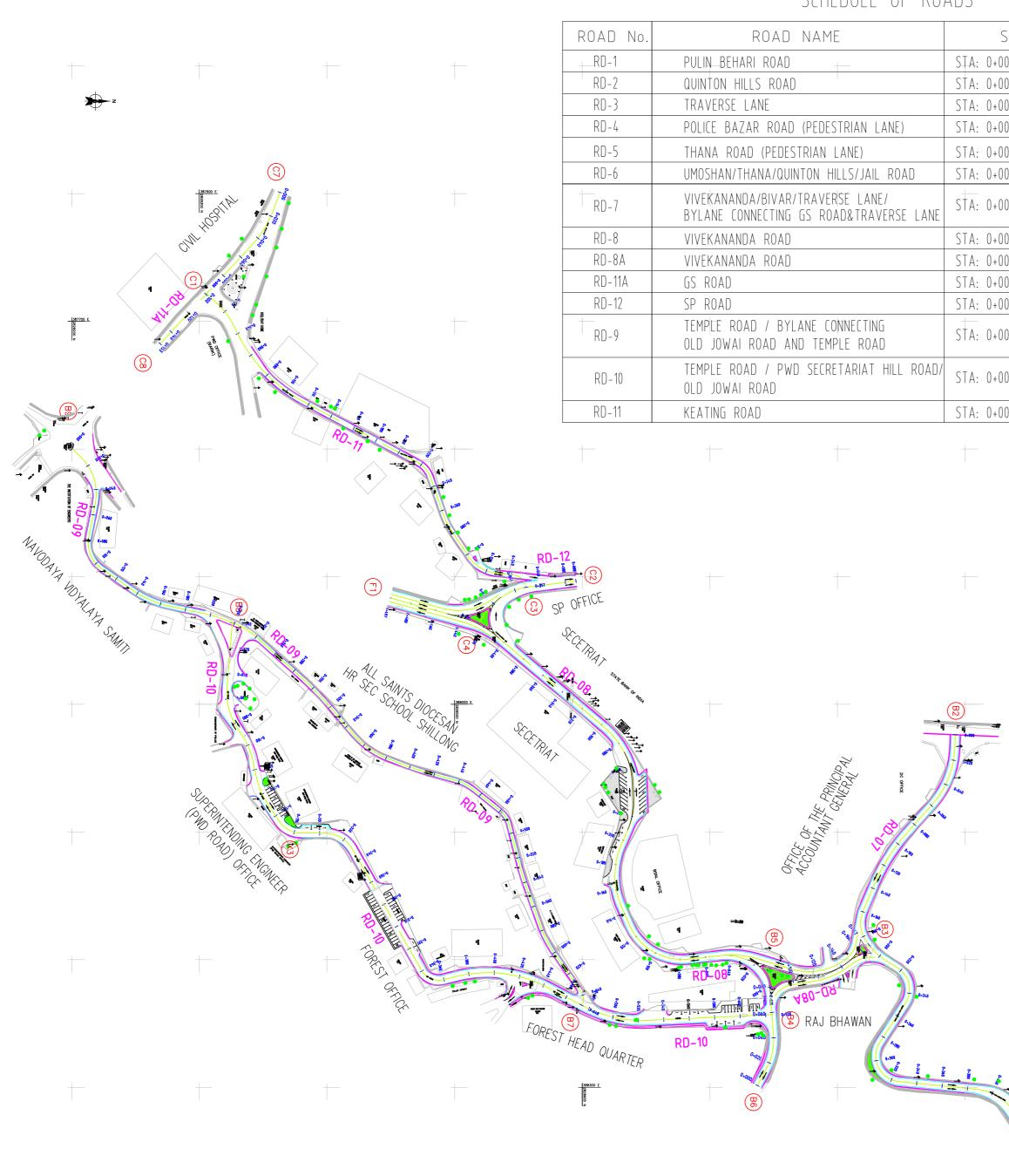
### DRAWINGS ARE FOR TENDER PURPOSES ONLY

				Designed	:	IPEG	Client
							SHILLONG
				Checked	:	O'BASEG	SMART CITY LIMIT
R1	14.01.2020     REVISED AS PER CLIENTS COMMENTS	DINFRA	24.01.2020	Approved	N	E FE	
Rev	v dd/mm/yyyy Description	Rev by	dd/mm/yyyy	Approved	:	Martin 2	

Note:1 ONLY SURFACE RELAYING,CLEANING OF STORM WATER DRAIN AND TRENCHES, PROVISION OF O/H CABLES Note:2 CLEANING OF STORM WATER DRAIN AND TRENCHES, PROVISION OF O/H CABLES Note:3 ELECTRICAL TRENCH ON LHS AND TELECOM SPACER ON LHS Note:4 ELECTRICAL TRENCH ON RHS AND TELECOM SPACER ON LHS

	Submitted By	Project:	Drg No : SH/LD-01
	IPE GLOBAL	DEVELOPMENT OF SMART ROAD IN SHILLONG	Scale : NTS
TED	Expanding Horizons, Enriching Lives.	Drg Title:	Date : 29.01.2020
			Contract No R1

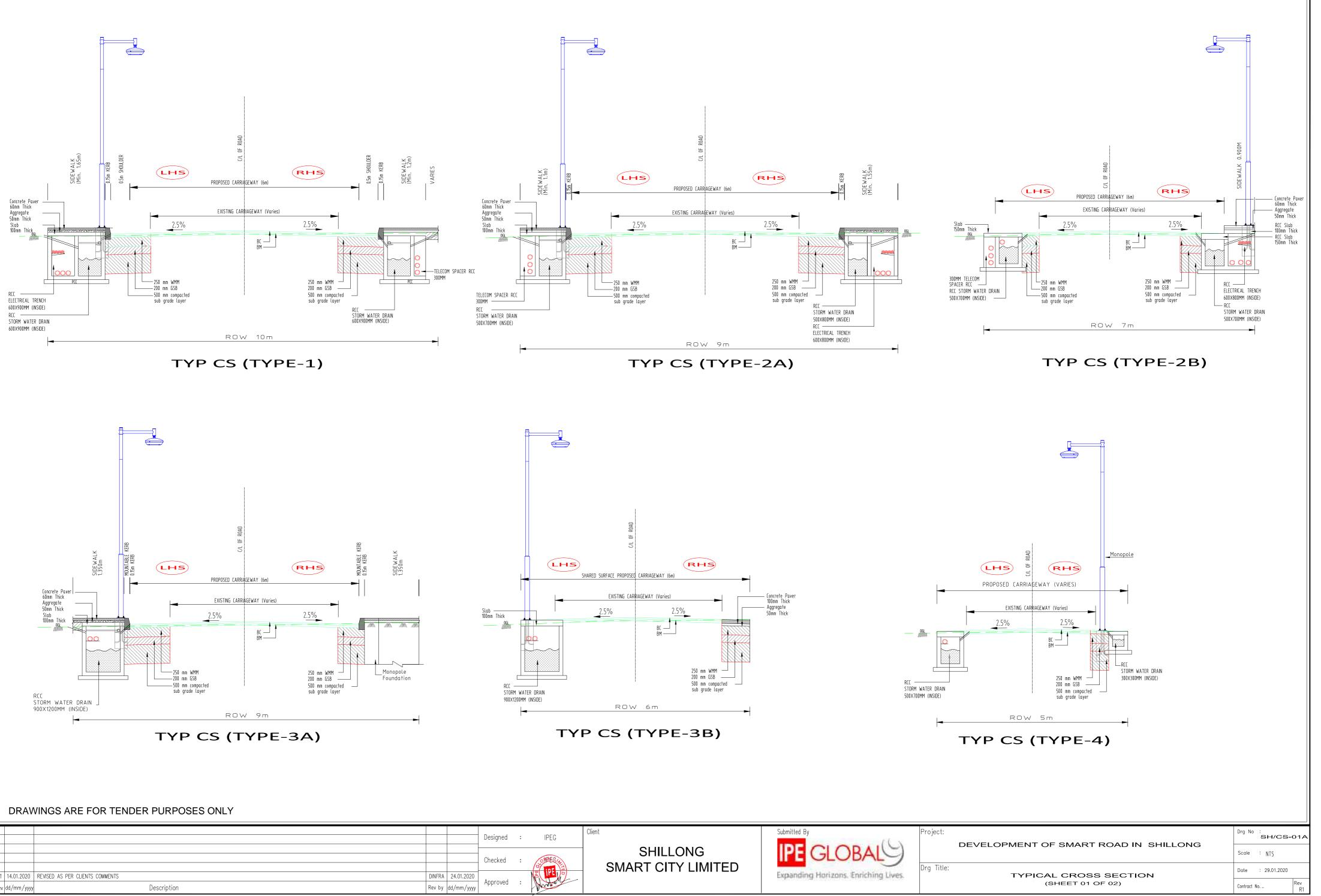
## SCHEDULE OF ROADS

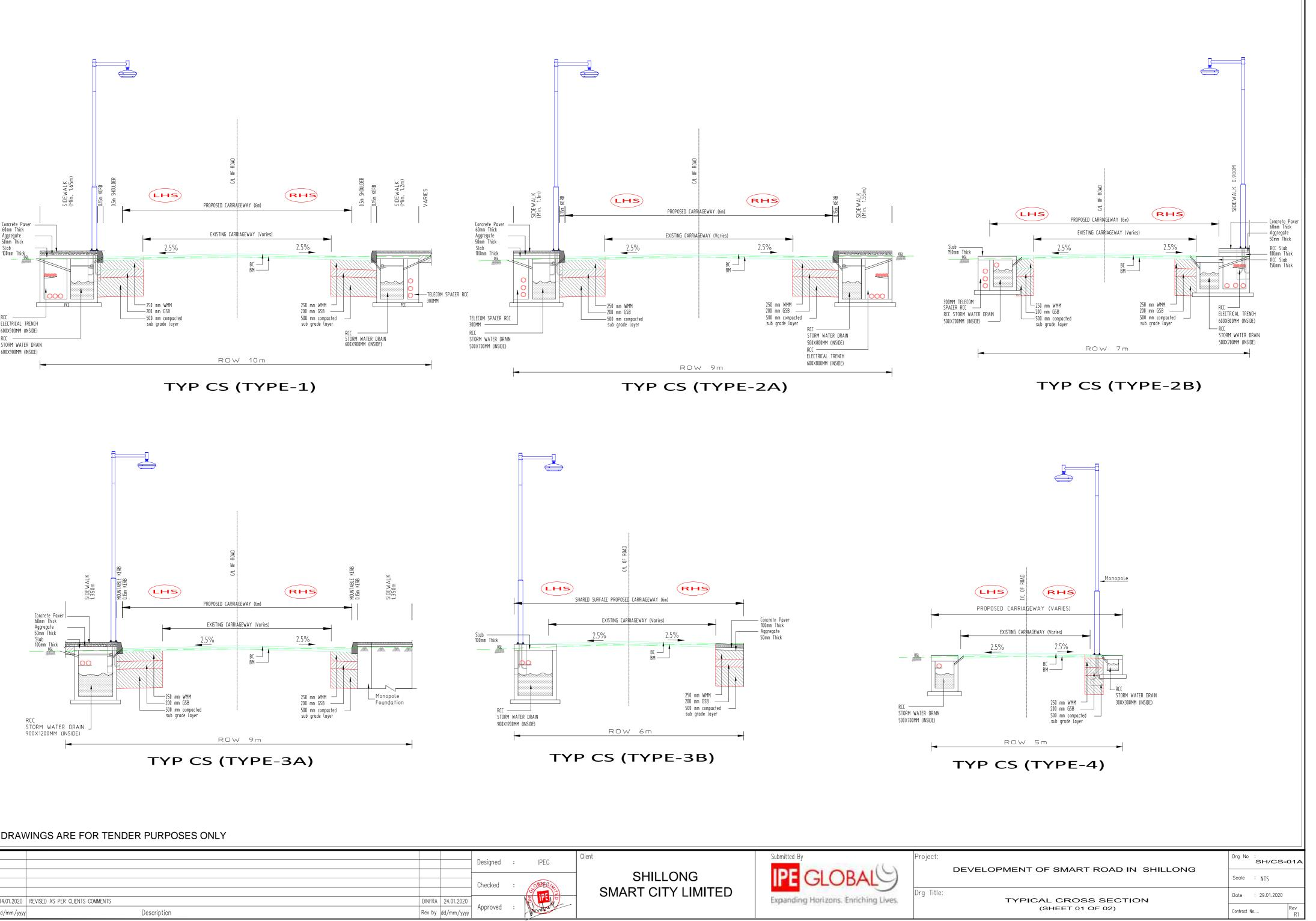



	DRA	WING\$ ARE FOR TENDER PURPOSES ONLY	+		+				+
					Designed	:	IPEG	Client	
					Checked	:			SHILLONG SMART CITY LIN
R1	14.01.2020	REVISED AS PER CLIENTS COMMENTS	DI	INFRA 24.01.2020	A	da			
Re	v dd/mm/yyyy	Description	Re	ev by dd/mm/yyyy	Approved	:	Without		

STATIONS	LE	NGTH (m)		- ***0-02		SCATR	
0+000 TO STA: 0+		412.76	+		RD-06		
)+000 TO STA: 0+		408.26					
)+000 TO STA: 0+		143.47		4) 5 5 4	X X		
)+000 TO STA: 0+		418.83					
)+000 TO STA: 0+		206.46					
)+000 TO STA: 0+	/63.85	763.85					
)+000 TO STA: 1+2	254.64	1254.64				+ b-240 5-260	
0+000 TO STA: 0+	496.62	496.62	/				
)+000 TO STA: 0+	167.47	167.47			-05		
)+000 TO STA: 0+	152.77	152.77					
)+000 TO STA: 0+	088.40	088.40					5 5 5
0+000 TO STA: 0+	648.30	648.30			RDLO2	POLICE STATION	SADA
0+000 TO STA: 0+	624.95	624.95	1 17 1		RAMAKDIO		
0+000 TO STA: 0+	356.62	356.62			VIVEKANANDA C	MISSION CULTURAL CENTRE	er <sup>ra</sup>
	+				+	<u>1397800 E</u>	are a
		MEGHALAYA LE ASSEMBL				2229500 V	- HEA and
		ASSELLE	GISLATE				
		SOLMBL.	Y SLATIVE I THE	Po			
			SIT CORE	MEGHALAYAT		A RD-01	2 1 1 1 1 1 1 1 1 1 1 1 1 1 1 1 1 1 1 1
			Set from	WATION BUS DOORT			0.540
	+-	387900 E 20 20	0.720	MEGHALAYATRANSPORT			0+560
		P RD-	-01	7		10-06	0+580
					a // [		• •
		and a second sec					<u>.</u>
		/////	-				
				and the second			
	$\vdash$			1.020 + K			
			<u>`</u>	0.960			
				0.940			
	+	+	-	4-470 	+	+	+
			en f				
	WRADS LAKE PAI	RK					
			en 19€2				
			0.740 A				
	+			+	+	+	
		- //	-				
	•						
<u>.</u>	+ • •	- <mark>1988.300 E</mark> 18	+	+	+	+	+
		829100 N					
	R0-07						
-	5						
$\mathbf{N}$							
,							
	+	+	+	+	+	+	
	Submitted By		Project:			Drg N	<sup>₩ :</sup> SH/KP-0 <sup>-</sup>
		CODAIC		PMENT OF SMAI	RT ROAD IN SHI		
	IPE C	PLOBAL				Scale	: 1:2000
.IMITED	Expanding H	larizons. Enriching Lives.	Drg Title:	KE	YPLAN	Date	: 29.01.2020
						Contra	ct No Rev

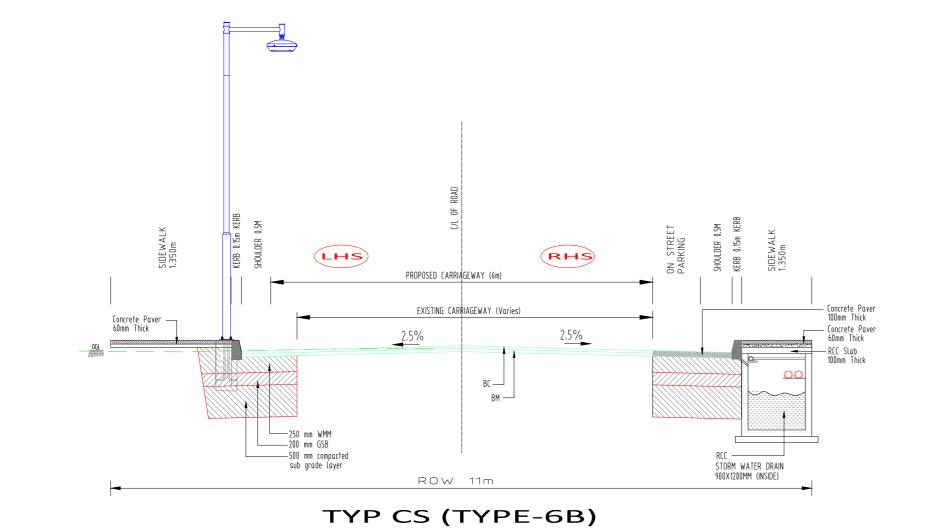
	DRAWINGS ARE FOR TENDER PURPOSES ONLY							
				Designed	:	IPEG	Client	
_				Checked	:	O HALCIA		SHILLONG SMART CITY LIM
	R1 14.01.2020 REVISED AS PER CLIENTS COMMENTS	DINFRA	24.01.2020	A	١		1	
R	Rev dd/mm/yyyy Description F	Rev by	dd/mm/yyyy	Approved	:	Wing a		

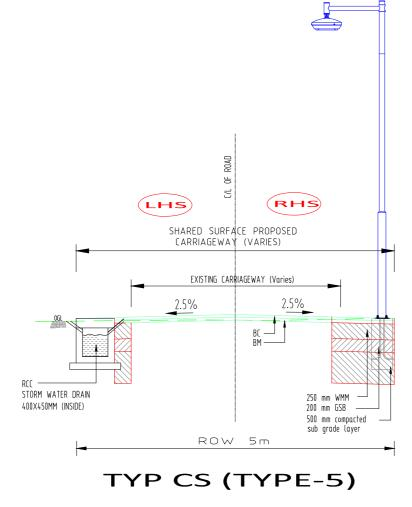




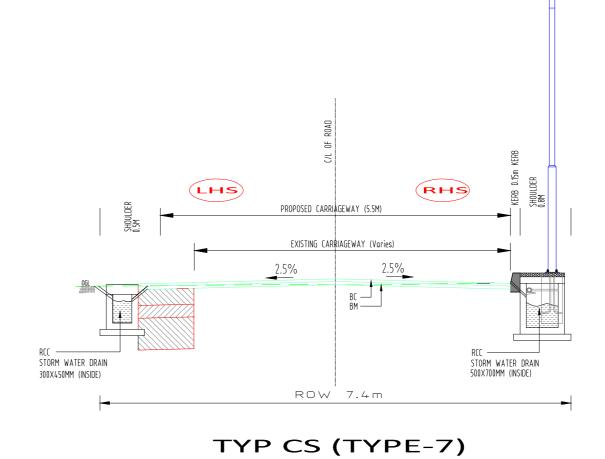


#### DRAWINGS ARE FOR TENDER PURPOSES ONLY

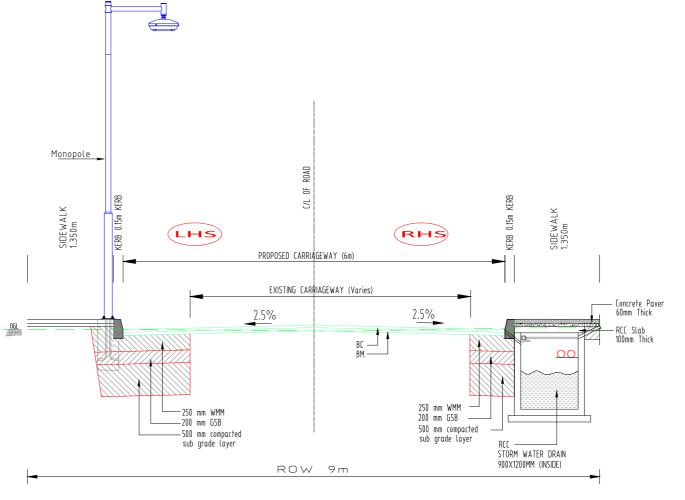





	Submitted By	Project:		Drg No	: SH/CS-01B
	PE GLOBAL		DEVELOPMENT OF SMART ROAD IN SHILLONG	Scale	: NTS
ITED	Expanding Horizons, Enriching Lives.	Drg Title:	TYPICAL CROSS SECTION	Date	: 29.01.2020
	e su tor a la realite da analite de la transforma de la catalita e se al la catte esta da 2000.		(SHEET 02 OF 02)	Contract No	o Rev R1



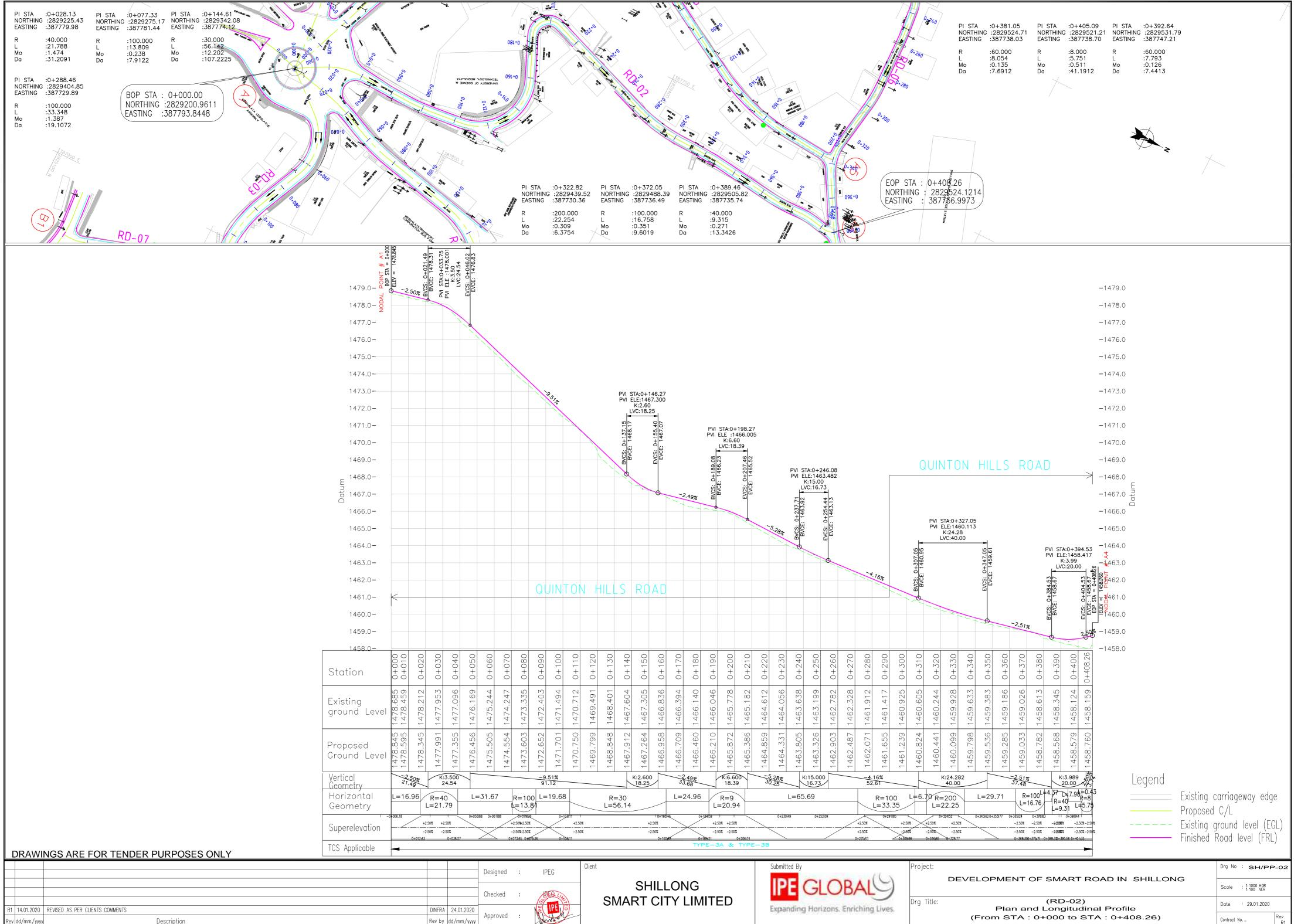
TYP CS (TYPE-6A)





								Ullent
					Designed	:	IPEG	
				-				
					Checked	:	OBALLIA	
								SM
R1	14.01.2020	REVISED AS PER CLIENTS COMMENTS	DINFRA	24.01.2020	Annen			
Rev	dd /mm /www	Description	Rev by	dd /mm /vvvv	Approved	:	Harden	

Contract No. ..

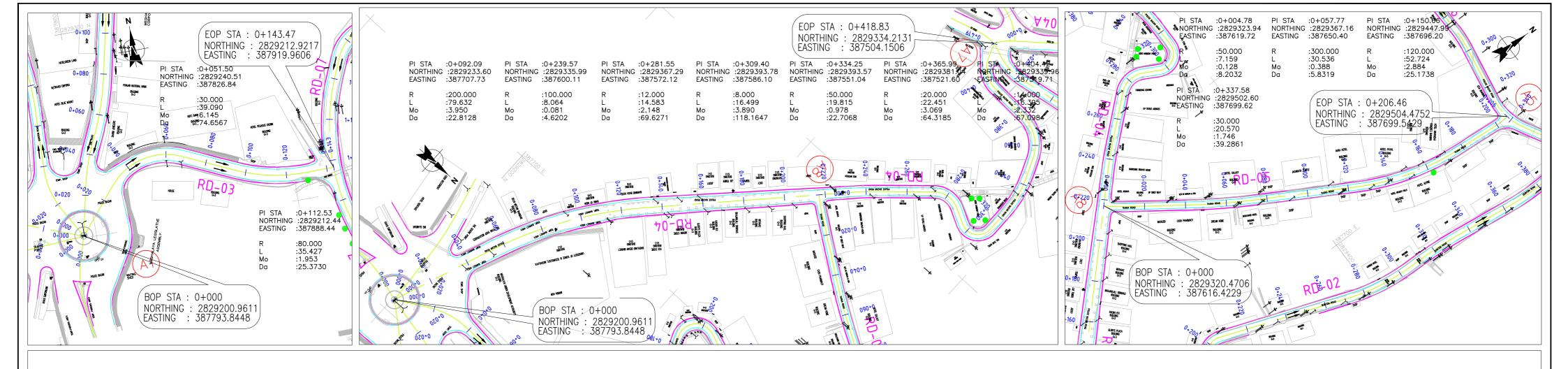


Description v dd/mm/yyyy

Approved : Rev by dd/mm/yyyy

(From STA : 0+000 to STA : 0+408.26)

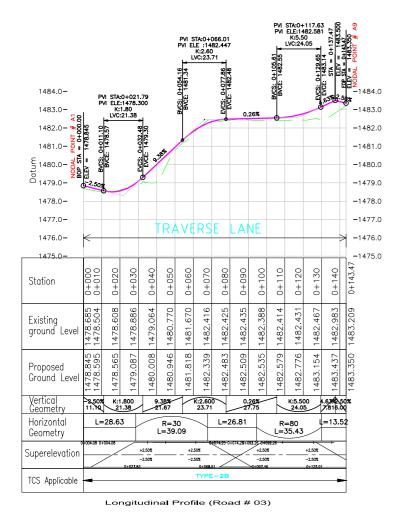
Contract No. ..



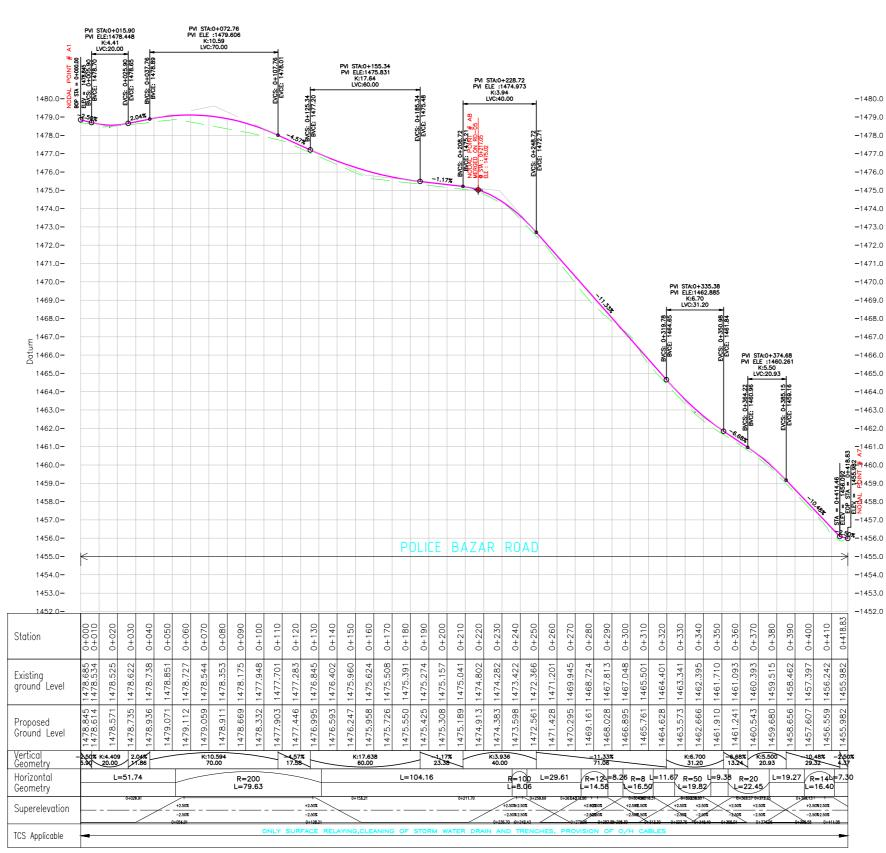
## Legend



Existing carriageway edge
Proposed C/L
Existing ground level (EGL)
Finished Road level (FRL)

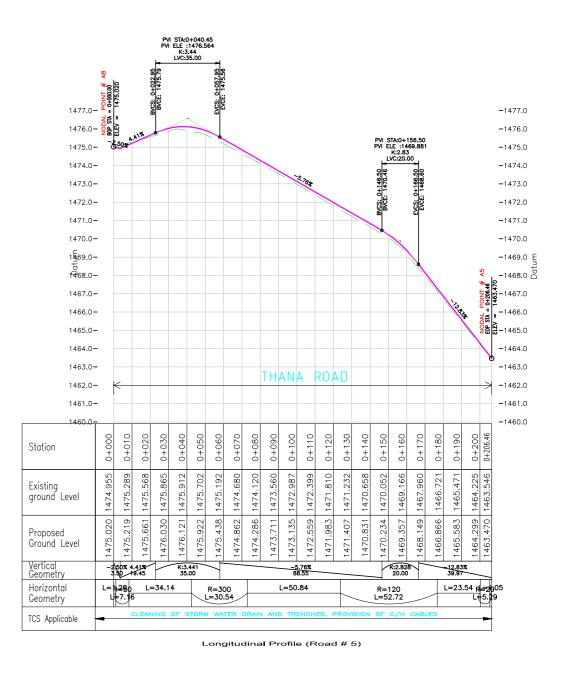






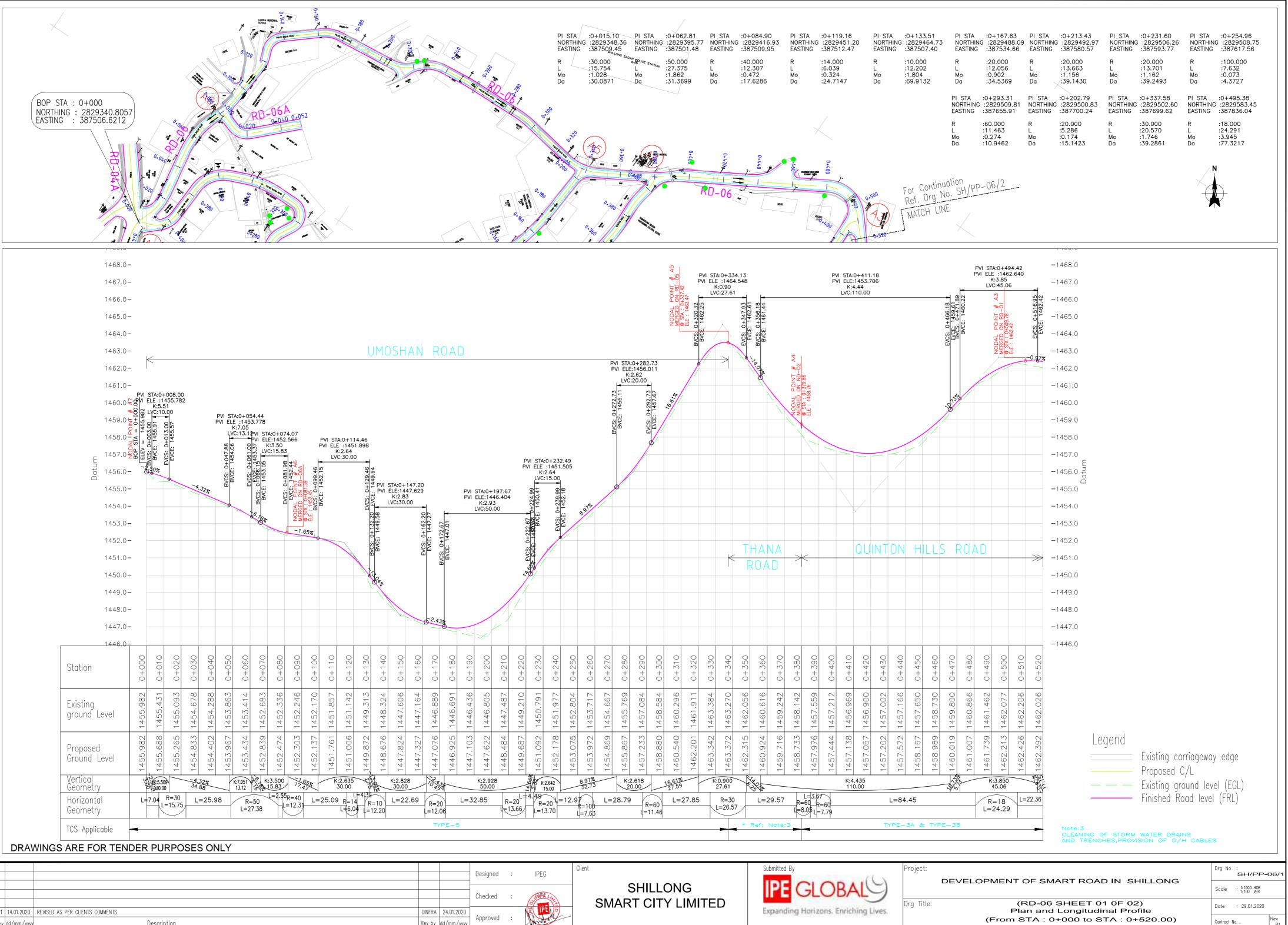
Longitudinal Profile (Road # 4)

				Designed	:	IPEG	Client
-				Checked	:	OBALLER A	SHILLONG SMART CITY LIMITED
	R1 14.01.2020 REVISED AS PER CLIENTS COMMENTS	DINFRA	24.01.2020	Anneniad			
f	Rev dd/mm/yyyy Description	Rev by	dd/mm/yyyy	Approved	:	Another	



 Submitted By
 Project:
 DEVELOPMENT OF SMART ROAD IN SHILLONG
 Drg No ::
 SH/PP-03\_4\_5

 Scale
 : 1:000 H0R
 Image: Scale in the image: Sca



					Designed	:	IPEG	Client
					Checked	•	TRAC ()	SHILLON
R1	14.01.2020	REVISED AS PER CLIENTS COMMENTS	DINFRA	24.01.2020			E IPE	SMART CITY L
≷ev	dd/mm/yyyy	Description	Rev by	dd/mm/yyyy	Approved	:	Anotary	

						Client
				Designed	: IPEG	
						SHILLON
				Checked	OBIALOW	
				oncorrod		SMART CITY LI
R1	14.01.2020 REVISED AS PER CLIENTS COMMENTS	DINFRA	24.01.2020	Annual	a li l	
Rev	dd/mm/yyyy Description	Rev by	dd/mm/yyyy	Approved	: Martine	

	1458.0-	_																								-1458.0
	1457.0-	-																								-1457.0
	1456.0-	_																								-1456.0
	Station	0+520 0+530	0+540	0+550	0+560	0+570	0+580	0+590	0+600	0+610	0+620	0+630	0+640	0+650	0+660	0+670	0+680	0+690	0+700	0+710	0+720	0+730	0+740	0+750	0+760	0+763.85
	Existing ground Level	1462.026 1461.845	1461.873	1462.101	1462.213	1462.347	1462.459	1462.562	1462.646	1462.677	1463.060	1463.463	1463.812	1464.132	1464.475	1464.844	1465.155	1465.434	1465.741	1466.077	1466.481	1466.934	1467.434	1467.925	1468.520	1468.744
	Proposed Ground Level	1462.392 1462.296	1462.248		1462.364	1462.480	1462.597	1462.713	1462.851	1463.055	1463.328	1463.648	1463.970	1464.291	1464.613	1464.934	1465.256	1465.577	1465.899	1466.220	1466.590	1467.042	1467.577	1468.194	1468.846	1468.960
	Vertical Geometry	7.75	K:1	14.053 30.00			1.16% 34.03			K:14.62 30.00	7					<u>3.22%</u> 87.06						K:12.1 40.0		6	52.200 (1.200)	
	Horizontal Geometry		36 R=3 L=21		L=18		R=40 =17.5		16.06	6 R= L=17		L	_=39	.60			R=20 _=39			L=23	3.92	R=100 L=9.1		23.09		9/
	TCS Applicable	-		TY	PE-3	5A &	TYPE	Е—ЗВ			-						TYP	E-5							-	-
	L	I																								
DRAWINGS	ARE FOR TENDE	ER PU	RPC	DSES	S ON	ILY																				
																				De	esigned	:		IPEG		Client
																				_						

PVI STA:0+607.13 PVI ELE:1462.913 K:14.63 LVC:30.00

POINT # X1 JAIL JUNCTION 5+610:00

: 0+622.13 E: 1463.40

SO:

WCS: 0+592.13 BVCE: 1462.74

ROAL

1.16%

1469.0-

1468.0-

1467.0-

1466.0-

1465.0-

1464.0-

1463.0-

1462.0-

1461.0-

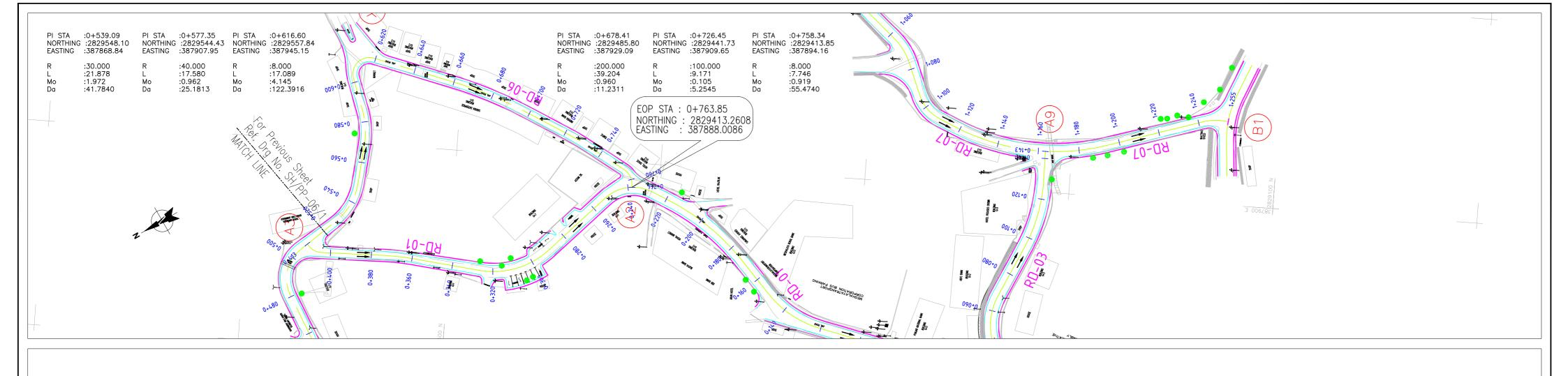
1460.0-

1459.0-

Da

-0.97

PVI STA:0+543.11 PVI ELE:1462.167 K:14.05 LVC:30.00



PVI STA:0+729.19 PVI ELE:1466.837 K:12.11 LVC:40.00

VCS: 0+709.19 BVCE: 1466.19

JAIL ROAD

760.45 1468.875

STA

52<sup>1,2</sup>50<sup>5</sup>

EVCS: 0+749.19 EVCE: 1468.14

0+763. 1468.9

BOP STA

-1469.0

-1468.0

-1467.0

-1466.0

-1465.0

-1464.0

-1463.0

-1462.0

-1461.0

-1460.0

-1459.0

## Legend

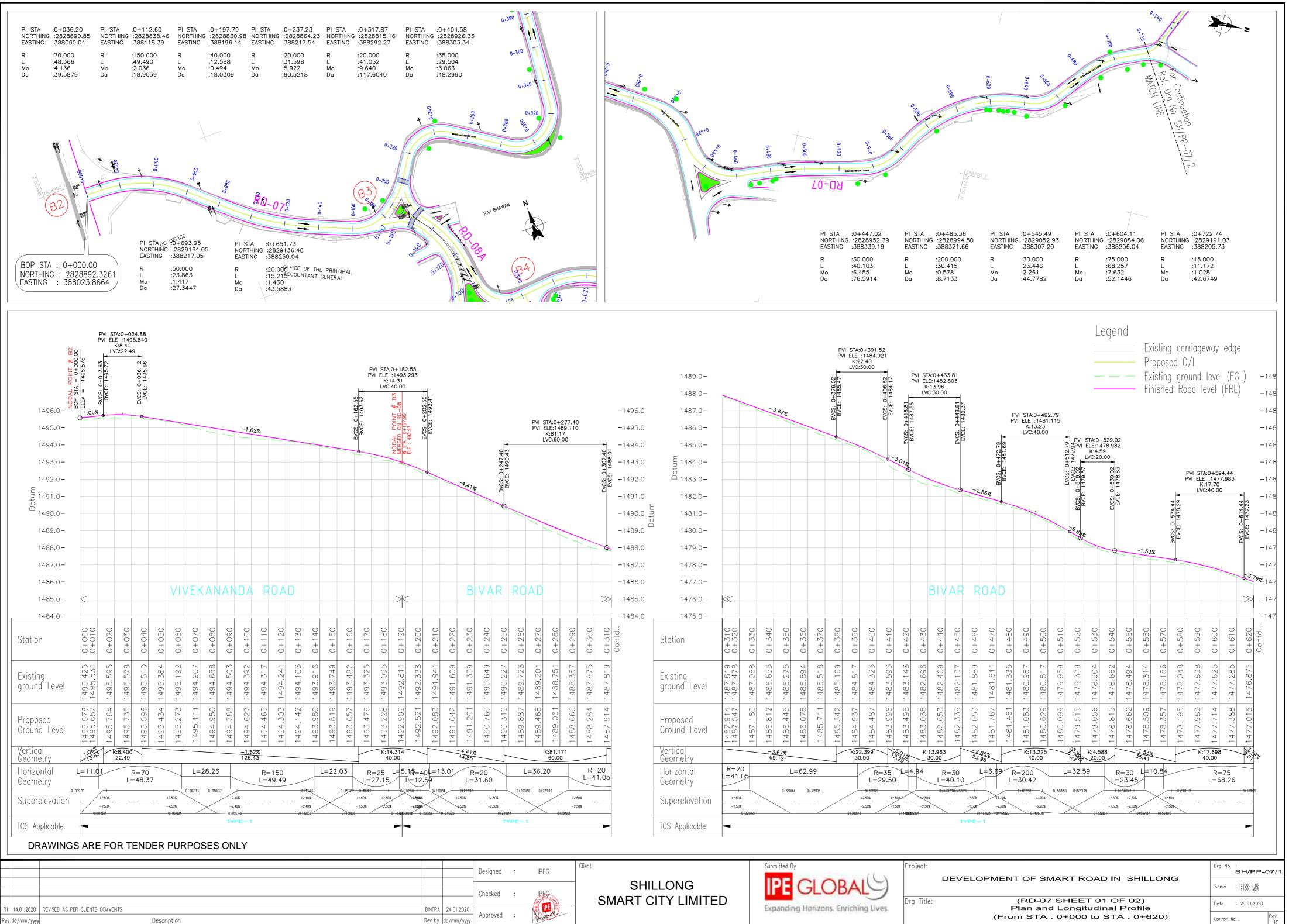
Existing carriageway edge Proposed C/L
Existing ground level (EGL)
Finished Road level (FRL)

Rev R1

G IMITED.



Drg No : SH/PP-06/2 Project: DEVELOPMENT OF SMART ROAD IN SHILLONG Scale : 1:1000 HOR 1:100 VER Drg Title: (RD-06 SHEET 02 0F 02) Date : 29.01.2020 Plan and Longitudinal Profile (From STA : 0+520 to STA : 0+763.85) Contract No. ..



					Designed	:	IPEG	Client
								SHILLONO
					Checked	:	IPEG	
							COBAL (14	SMART CITY LI
R1	14.01.2020	REVISED AS PER CLIENTS COMMENTS	DINFRA	24.01.2020	1			
Rev	dd/mm/yyyy	Description	Rev by	dd/mm/yyyy	Approved	:	Wrote C	